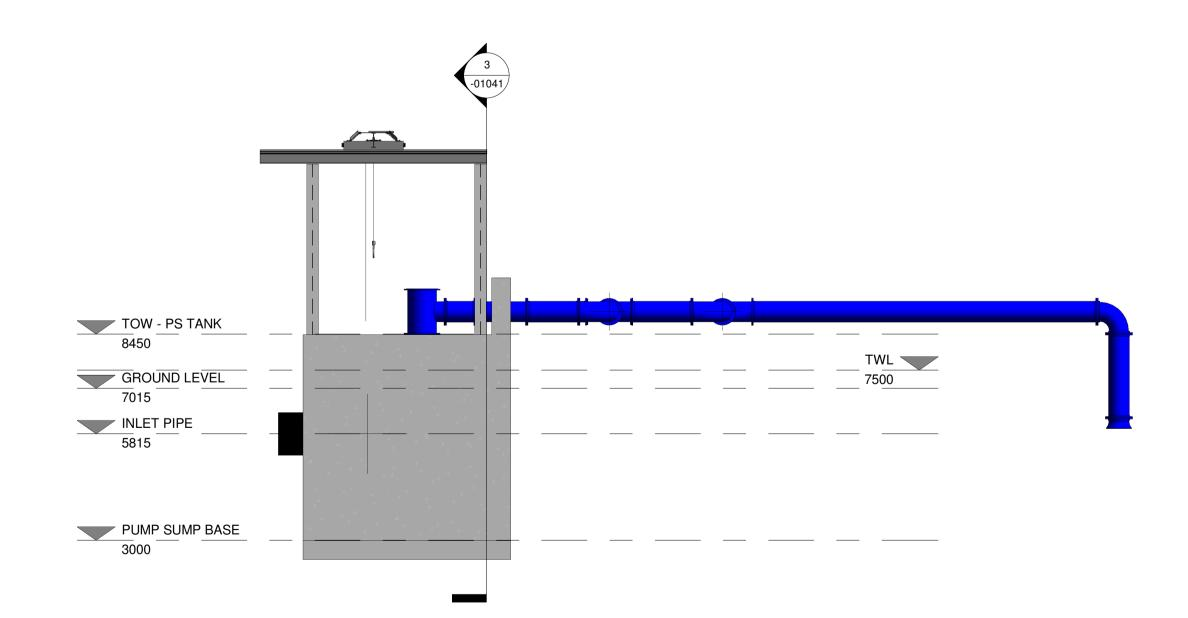
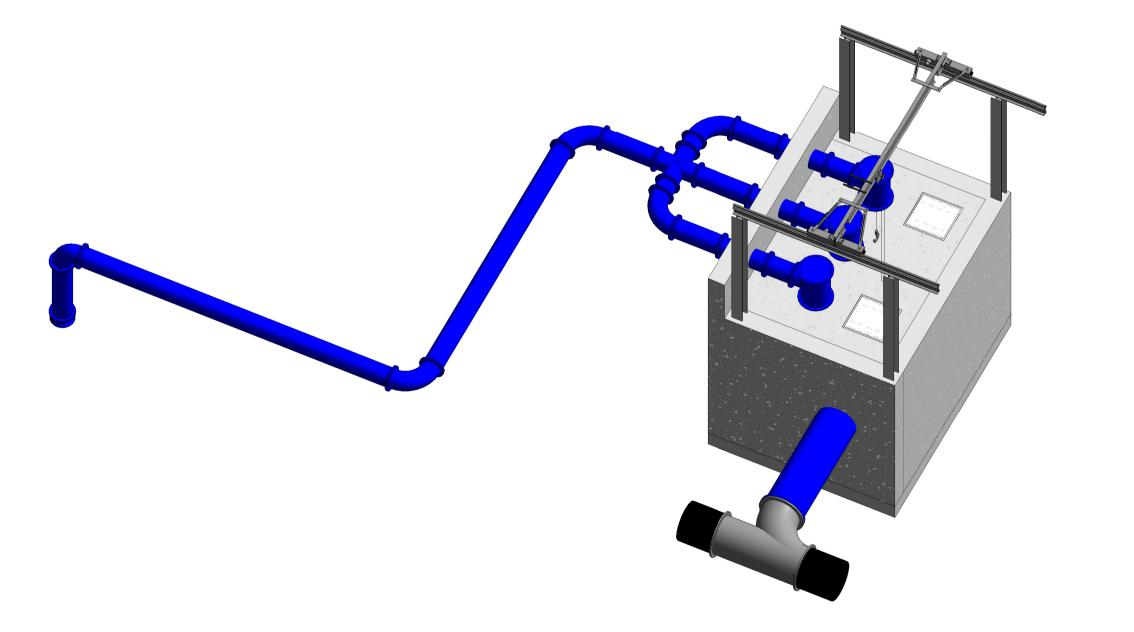


2 East 1:100







3 North 1:100

3D Overall View

Copyright

This drawing and any design here on is the copyright of the Consultants and must not be reproduced without their written consent.

All drawings remain the property of the Consultants.

THIS DRAWING TO BE READ IN CONJUNCTION WITH ALL RELEVANT ARCHITECTS AND ENGINEERS DRAWINGS.

FIGURED DIMENSIONS ONLY TO BE TAKEN FROM THIS DRAWING.

ALL LEVELS ARE IN METRES AND RELATE TO DATUM AT MALIN HEAD.

THIS DRAWING IS REPRODUCED FROM DIGITAL MAPS:
O.S. MAPS - Scale 1:2,500
O.S. MAPS - Scale 1:1,000

DISCOVERY SERIES - Scale 1:50,000

ALL MAPS ARE REFERENCED TO IRISH NATIONAL GRID (I.T.M.)

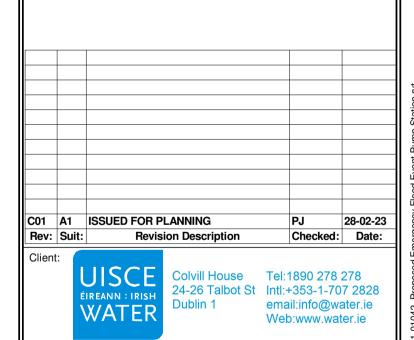
REPRODUCED FROM THE ORDNANCE SURVEY OF IRELAND BY PERMISSION OF THE GOVERNMENT. LICENSE NO. 3-3-34.

THIS DRAWING IS A COPY OF AN ELECTRONIC FILE AND IS COPYRIGHT.

ALL DIMENSIONS TO BE CHECKED ON SITE.

ALL MATERIALS AND WORKMANSHIP TO BE IN ACCORDANCE WITH ENGINEERS SPECIFICATION.

IT IS THE CONTRACTORS RESPONSIBILITY TO VERIFY ALL DIMENSIONS AND LEVELS PRIOR TO COMMENCEMENT OF CONSTRUCTION.



Project:

CASTLETROY WASTEWATER TREATMENT PLANT

Clients Representative:

J. B. Barry and Partners Limited Consulting Engineers

Classon House Tel: +353 1 485 1400
Dundrum Business email: info@jbbarry.ie
Park Dundrum Road
Dublin 14

rk Dundrum Road blin 14	web: ww	w.jbbarry		
By: LHA		Date:	14/07/22	
d By: PH		Date:	14/07/22	
<u> </u>			<u> </u>	<u> </u>

Approved by: PJ Date: 14/07/22

Internal Project No. 20701-JBB-00-XX-DR-Z PLANNING

Drawing Title:

PROPOSED EMERGENCY FLOOD EVENT P.S ELEVATIONS AND 3D VIEW

Scales: 1:100

Drawing No: Sheet No: Revision: Su 20701-JBB-00-XX-DR-Z -01042 C01